

# Legend

#### **AAA Travel Information** On Map: Trip Origin Interstate Trip Destination TransCanadian Hwy Construction 10 Canadian Autoroute Stopover Scenic Byway Details: Controlled Access US Highway Construction Info State/Provincial Route Toll Bridge and Ferry Info Primary Rest Area with facilities Strict Speed Enforcement Info Secondary Rest Area without facilities Advisorv Service Plaza Local See detailed Scenic Information Unpaved Welcome Center after the last Map/Directions page Exit Number Tunnel Exit Number Ferry, Auto

#### ©2016 AAA, GOOGLE

These directions are provided solely as a guideline. No representation is made or warranty given as to their content, route, practicability or efficiency.

User assumes all risk of use. AAA and its suppliers assume no responsibility for any loss or delay from use.

Ferry, Passenger

GFL

Gas, Food, Lodging

AAA Approved Restaurants/Lodging

# TripTik® Overview Directions

From: 13800 Veterans Way, Orlando, FL To: 805 W 11Th St, Panama City, FL

Total Distance: 373.5 miles (601.1km)

Total Estimated Time: 7 hrs., 28 mins.

#### **Directions**

From: 13800 Veterans Way, Orlando, FL
To: 4721 E Colonial Dr, Orlando, FL
Total Distance: 20.6 miles (33.2km)
Total Estimated Time: 0 hrs., 25mins.

- 1. Head northwest on Veterans Way Drive for 0.2 miles.
- 2. Turn right to stay on Veterans Way Drive for 0.3 miles.
- 3. Turn right onto Lake Nona Blvd Drive for 0.6 miles.
- Turn right onto the FL-417 N ramp to Orlando / Sanford Toll road -Drive for 0.3 miles.
- 5. Merge onto FL-417 Toll N Toll road Drive for 13.3 miles.
- 6. Take exit 33B to merge onto FL-408 W toward Orlando Toll road Drive for 3.4 miles.
- 7. Take exit 14 for FL-436 / Semoran Blvd toward Airport Partial toll road Drive for 0.2 miles.
- 8. Turn right onto S Semoran Blvd Drive for 1.1 miles.
- 9. Turn left onto E Colonial Dr Drive for 1.1 miles.

From: 4721 E Colonial Dr, Orlando, FL

To: 675 W Orange Blossom Trail, Apopka, FL

Total Distance: 16.7 miles (26.9km) Total Estimated Time: 0 hrs., 37mins.

- Head west on E Colonial Dr toward Gear Lake Ave Drive for 4.1 miles.
- 11. Turn right onto US-441 N / N Orange Blossom Trail Drive for 6.7 miles.
- 12. Keep left to stay on US-441 N / N Orange Blossom Trail Continue to follow US-441 N Drive for 5.9 miles.

From: 675 W Orange Blossom Trail, Apopka, FL

To: **36430 County Rd 452, Eustis, FL**Total Distance: **21.0 miles (33.8km)**Total Estimated Time: **0 hrs., 31mins.** 

(continued on next page)



(continued from previous page)

- 13. Head northwest on US-441 N toward Vick Rd Drive for 13.6 miles.
- 14. Turn right onto FL-44 E Drive for 2.1 miles.
- 15. Turn left onto E Orange Ave Drive for 1.2 miles.
- 16. Turn right onto County Rd 44 W / Deland Rd Continue to follow County Rd 44 W Drive for 1.1 miles.
- 17. Turn left to stay on County Rd 44 W Drive for 2.9 miles.
- 18. Turn right onto County Rd 452 Drive for a short distance.

From: 36430 County Rd 452, Eustis, FL
To: 15050 Se Hwy 42, Weirsdale, FL
Total Distance: 18.5 miles (29.8km)
Total Estimated Time: 0 hrs., 21mins.

- 19. Head northwest on County Rd 452 toward Paradise Ln Drive for 9.2 miles.
- 20. Continue onto SE Hwy 452 Drive for 1.6 miles.
- 21. Turn left onto SE Hwy 42 Drive for 7.8 miles.

From: 15050 Se Hwy 42, Weirsdale, FL

To: 13 S Pine Ave, Ocala, FL

Total Distance: 22.5 miles (36.2km) Total Estimated Time: 0 hrs., 34mins.

- 22. Head west on SE Hwy 42 toward SE 150th Avenue Rd Drive for 5.0 miles.
- 23. Turn right onto US-27 N / US-441 N Drive for 17.5 miles.

From: 13 S Pine Ave, Ocala, FL To: 21831 Us-27, Williston, FL

Total Distance: 21.7 miles (34.9km) Total Estimated Time: 0 hrs., 26mins.

- 24. Head north on S Pine Ave toward W Silver Springs Blvd Drive for 0.7 miles.
- 25. Turn left onto NW 10th St Drive for 1.8 miles.
- 26. Continue onto US-27 N / NW Blitchton Rd Continue to follow US-27 N Drive for 19.3 miles.

From: **21831 Us-27, Williston, FL** To: **1831 Fl-500, Chiefland, FL** 



(continued from previous page)

Total Distance: 22.3 miles (35.9km) Total Estimated Time: 0 hrs., 24mins.

- 27. Head northwest on US-27 N toward NE 25 St Drive for 3.2 miles.
- 28. Continue onto W Noble Ave Drive for 0.5 miles.
- 29. Continue straight onto US-27 ALT N Drive for 18.6 miles.

From: **1831 FI-500, Chiefland, FL** To: **25443 Us-19, Old Town, FL** 

Total Distance: 20.2 miles (32.5km) Total Estimated Time: 0 hrs., 24mins.

- 30. Head west on US-27 ALT N toward NE 10 Ave Drive for 7.5 miles.
- 31. Turn right onto N Main St Drive for a short distance.
- 32. Continue onto US-19 N / US-27 ALT N / US-98 N / Young Blvd Continue to follow US-19 N/US-27 ALT N/US-98 N Drive for 12.6 miles.

From: **25443 Us-19, Old Town, FL**To: **4444 Us-19, Steinhatchee, FL** 

Total Distance: 21.3 miles (34.3km)

Total Estimated Time: **0 hrs.**, **21mins**.

33. Head west on US-19 N / US-27 ALT N / US-98 N toward Hatch St - Drive for 21.3 miles.

From: 4444 Us-19, Steinhatchee, FL

To: 11595 Us-19, Perry, FL

Total Distance: 19.1 miles (30.7km) Total Estimated Time: 0 hrs., 17mins.

34. Head northwest on US-19 N / US-27 ALT N / US-98 N toward NW 888 St - Drive for 19.1 miles.

From: **11595 Us-19, Perry, FL** To: **8430 W U.S 98, Perry, FL** 

Total Distance: 21.3 miles (34.3km) Total Estimated Time: 0 hrs., 24mins.

- 35. Head northwest on US-19 N / US-27 ALT N / US-98 N toward Bill Howell Rd Drive for 13.7 miles.
- 36. Turn left onto W Hampton Springs Ave / W U.S 98 Continue to follow W U.S 98 Drive for 7.6 miles.



(continued from previous page)

From: **8430 W U.S 98, Perry, FL**To: **FI-30, Monticello, FL** 

Total Distance: 21.7 miles (34.9km) Total Estimated Time: 0 hrs., 20mins.

37. Head northwest on US-98 W - Drive for 21.7 miles.

From: FI-30, Monticello, FL

To: 1806 Bloxham Cutoff Rd, Crawfordville, FL

Total Distance: 20.6 miles (33.2km) Total Estimated Time: 0 hrs., 22mins.

38. Head west on US-98 W toward FL-59 N - Drive for 9.3 miles.

39. Turn right onto FL-267 N - Drive for 11.3 miles.

From: 1806 Bloxham Cutoff Rd, Crawfordville, FL

To: 4648 Stoutamire Rd, Tallahassee, FL Total Distance: 19.7 miles (31.7km) Total Estimated Time: 0 hrs., 20mins.

40. Head west on FL-267 N toward Lonnie Raker Ln - Drive for 19.5 miles.

41. Turn right onto FL-20 E - Drive for 0.3 miles.

From: 4648 Stoutamire Rd, Tallahassee, FL

To: **13311 Fl-20, Bristol, FL** 

Total Distance: 19.4 miles (31.2km)
Total Estimated Time: 0 hrs., 20mins.

42. Head west on FL-20 W toward Osprey Ln - Drive for 19.4 miles.

From: **13311 Fl-20, Bristol, FL**To: **Co Rd 274, Altha, FL** 

Total Distance: 18.5 miles (29.8km)
Total Estimated Time: 0 hrs., 24mins.

43. Head west on FL-20 W toward Old Post Rd - Drive for 7.0 miles.

44. Turn right onto FL-71 N / Main St N Continue to follow FL-71 N - Drive for 9.6 miles.

45. Turn left onto NW J P Peacock Rd - Drive for 1.9 miles.

46. Turn left onto Co Rd 274 - Drive for a short distance.

From: Co Rd 274, Altha, FL

To: 16739 Us-231, Fountain, FL

# **TripTik**® Overview Directions

(continued from previous page)

Total Distance: 21.1 miles (34.0km) Total Estimated Time: 0 hrs., 23mins.

47. Head southwest on Co Rd 274 toward Hamilton Springs Rd - Drive for 14.3 miles.

48. Turn left onto Co Rd 167 - Drive for a short distance.

49. Continue onto State Hwy 167 - Drive for 0.6 miles.

50. Turn left onto US-231 S - Drive for 6.2 miles.

From: 16739 Us-231, Fountain, FL
To: 2823 N E Ave, Panama City, FL
Total Distance: 22.6 miles (36.4km)
Total Estimated Time: 0 hrs., 25mins.

51. Head south on US-231 S - Drive for 22.5 miles.

52. Turn left onto FL-389 S - Drive for a short distance.

From: 2823 N E Ave, Panama City, FL To: 805 W 11Th St, Panama City, FL Total Distance: 4.7 miles (7.6km) Total Estimated Time: 0 hrs., 11mins.

53. Head south on FL-389 S / N E Ave toward C2314 / Game Farm Rd - Drive for 0.5 miles.

54. Turn right onto Sherman Ave - Drive for 1.4 miles.

55. Turn right onto E 15th St - Drive for 1.0 miles.

56. Turn left onto N Cove Blvd / Martin Luther King Jr Blvd - Drive for 0.5 miles.

57. Turn right onto E 11th St - Drive for 1.3 miles.



13800 Veterans Way, Orlando, FL to 4721 E Colonial Dr, Orlando, FL





5. Merge onto FL-417 Toll N Toll road - Drive for 13.3 miles.

**TripTik®** 





#### **Directions**



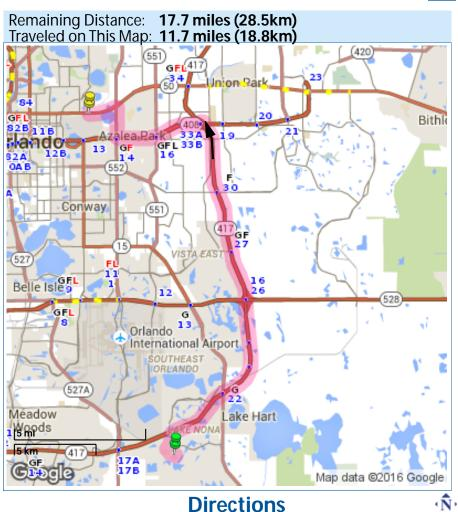
- 1. Head northwest on Veterans Way Drive for 0.2 miles.
- 2. Turn right to stay on Veterans Way Drive for 0.3 miles.
- 3. Turn right onto Lake Nona Blvd Drive for 0.6 miles.
- 4. Turn right onto the FL-417 N ramp to Orlando / Sanford Toll road Drive for 0.3 miles.

(continued on next page)



#### Continuing to 4721 E Colonial Dr, Orlando, FL



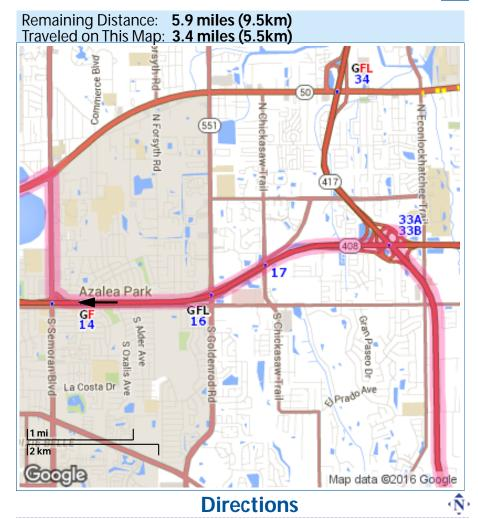


5a. Continue on FL-417 Toll N Toll road



#### Continuing to 4721 E Colonial Dr, Orlando, FL

Map 3



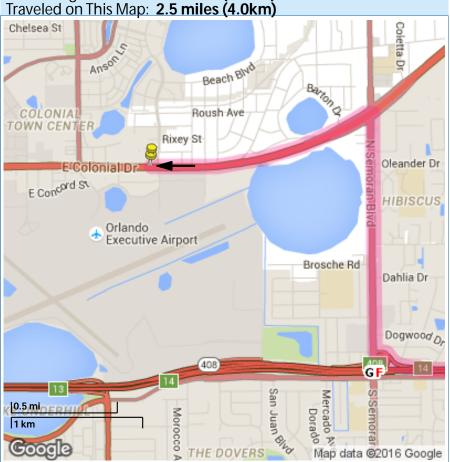
6. Take exit 33B to merge onto FL-408 W toward Orlando Toll road - Drive for 3.4 miles.



#### Continuing to 4721 E Colonial Dr, Orlando, FL



Remaining Distance: 2.5 miles (4.0km) Traveled on This Map: 2.5 miles (4.0km)



### **Directions**

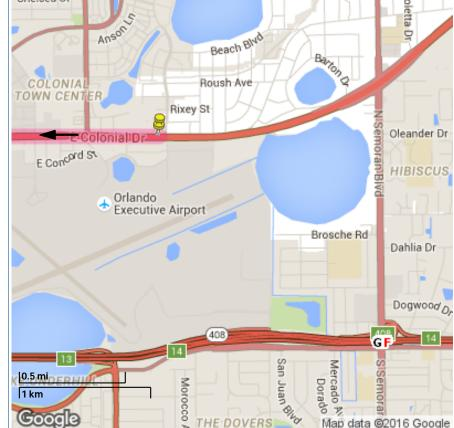
- 7. Take exit 14 for FL-436 / Semoran Blvd toward Airport Partial toll road - Drive for 0.2 miles.
- 8. Turn right onto S Semoran Blvd Drive for 1.1 miles.
- 9. Turn left onto E Colonial Dr Drive for 1.1 miles.



#### 4721 E Colonial Dr, Orlando, FL to 675 W Orange Blossom Trail, Apopka, FL



Total Distance: 16.7 miles (26.9km) Time: 0 hrs., 37mins. Traveled on This Map: 0.6 miles (1.0km) Chelsea St Anson Beach Blvd Barron COLONIA Roush Ave



# **Directions**



10. Head west on E Colonial Dr toward Gear Lake Ave - Drive for 4.1 miles.

10



#### Continuing to 675 W Orange Blossom Trail, Apopka, FL



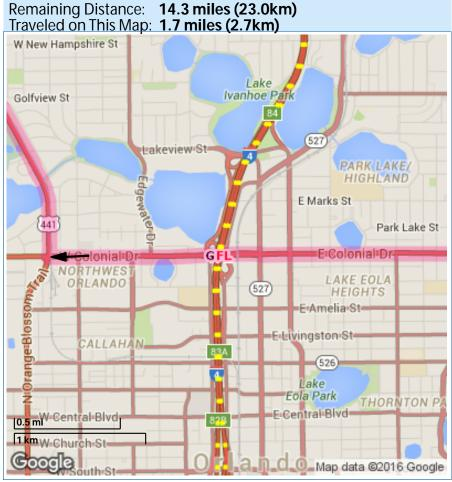


10a.Head west on E Colonial Dr toward Gear Lake Ave



# Continuing to 675 W Orange Blossom Trail, Apopka, FL





10b.Head west on E Colonial Dr toward Gear Lake Ave

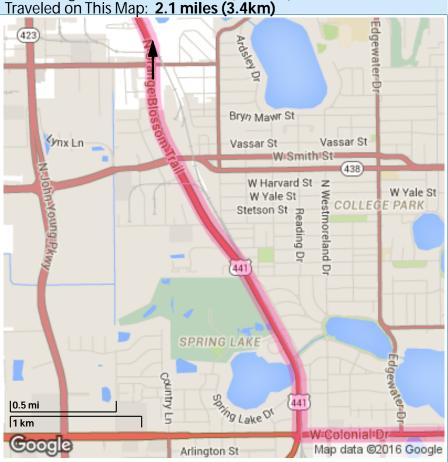
**Directions** 



#### Continuing to 675 W Orange Blossom Trail, Apopka, FL



Remaining Distance: 12.6 miles (20.3km)
Traveled on This Map: 2.1 miles (3.4km)



#### **Directions**

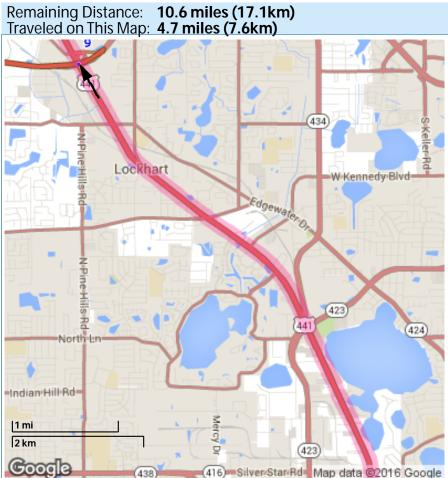


11. Turn right onto US-441 N / N Orange Blossom Trail - Drive for 6.7 miles.



#### Continuing to 675 W Orange Blossom Trail, Apopka, FL





12. Keep left to stay on US-441 N / N Orange Blossom Trail Continue to follow US-441 N - Drive for 5.9 miles.

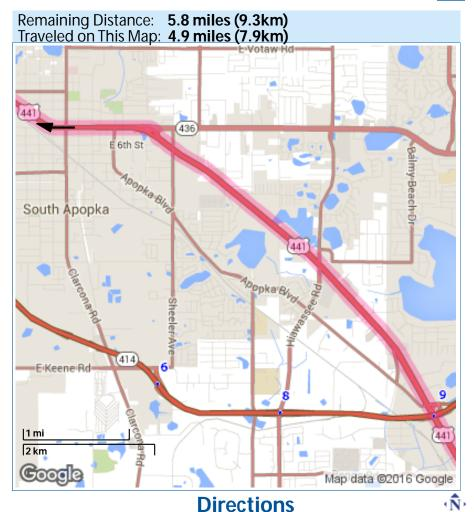
**Directions** 



#### Continuing to 36430 County Rd 452, Eustis, FL







12a.Continue on US-441 N / N Orange Blossom Trail Continue to follow US-441 N



#### Continuing to 36430 County Rd 452, Eustis, FL





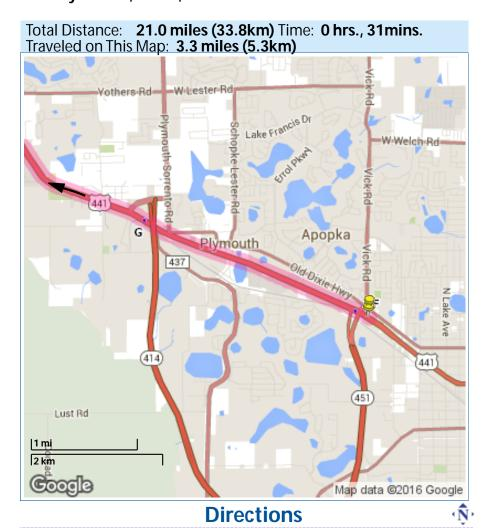
12b.Continue on US-441 N / N Orange Blossom Trail Continue to follow US-441 N



# 675 W Orange Blossom Trail, Apopka, FL to 36430 County Rd 452, Eustis, FL





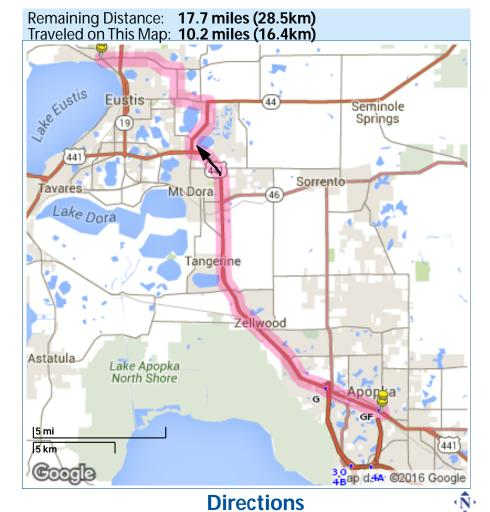


13. Head northwest on US-441 N toward Vick Rd - Drive for 13.6 miles.



Continuing to 36430 County Rd 452, Eustis, FL





13a.Head northwest on US-441 N toward Vick Rd

18



#### Continuing to 36430 County Rd 452, Eustis, FL



Remaining Distance: **7.5 miles (12.1km)**Traveled on This Map: **7.1 miles (11.4km)** 



# **Directions**

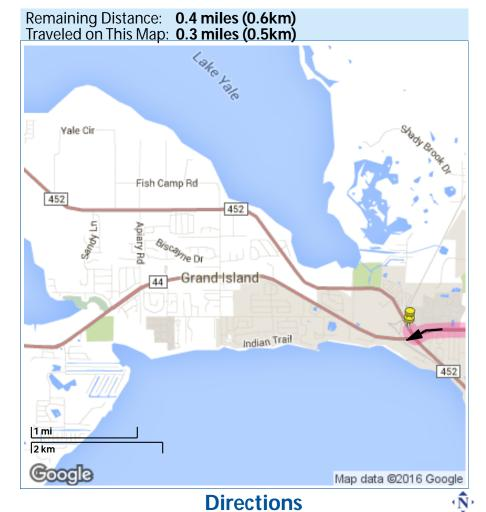


- 14. Turn right onto FL-44 E Drive for 2.1 miles.
- 15. Turn left onto E Orange Ave Drive for 1.2 miles.
- 16. Turn right onto County Rd 44 W / Deland Rd Continue to follow County Rd 44 W Drive for 1.1 miles.
- 17. Turn left to stay on County Rd 44 W Drive for 2.9 miles.



# Continuing to 36430 County Rd 452, Eustis, FL





18. Turn right onto County Rd 452 - Drive for a short distance.

20



#### 36430 County Rd 452, Eustis, FL to 15050 Se Hwy 42, Weirsdale, FL







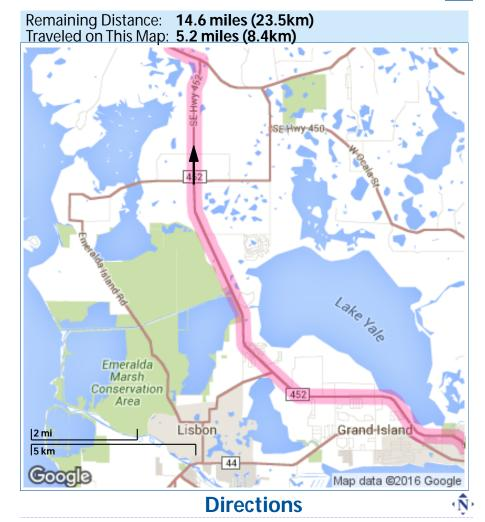


19. Head northwest on County Rd 452 toward Paradise Ln - Drive for 9.2 miles.



#### Continuing to 15050 Se Hwy 42, Weirsdale, FL





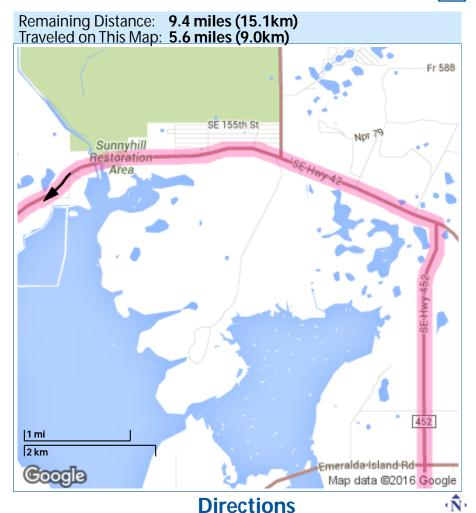
19a.Head northwest on County Rd 452 toward Paradise Ln



#### Continuing to 15050 Se Hwy 42, Weirsdale, FL







20. Continue onto SE Hwy 452 - Drive for 1.6 miles.

21. Turn left onto SE Hwy 42 - Drive for 7.8 miles.



#### Continuing to 13 S Pine Ave, Ocala, FL





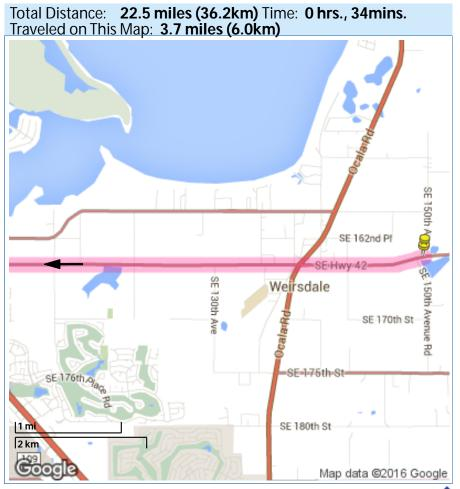
21a.Continue on SE Hwy 42

24



15050 Se Hwy 42, Weirsdale, FL to 13 S Pine Ave, Ocala,





**Directions** 

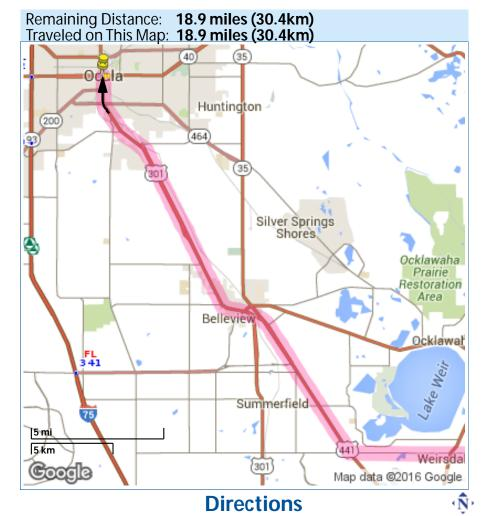
22. Head west on SE Hwy 42 toward SE 150th Avenue Rd - Drive for 5.0 miles.

26



#### Continuing to 13 S Pine Ave, Ocala, FL





23. Turn right onto US-27 N / US-441 N - Drive for 17.5 miles.



#### 13 S Pine Ave, Ocala, FL to 21831 Us-27, Williston, FL







# **Directions**

- ۱Ñ
- 24. Head north on S Pine Ave toward W Silver Springs Blvd Drive for 0.7 miles.
- 25. Turn left onto NW 10th St Drive for 1.8 miles.
- 26. Continue onto US-27 N / NW Blitchton Rd Continue to follow US-27 N Drive for 19.3 miles.



#### Continuing to 1831 FI-500, Chiefland, FL



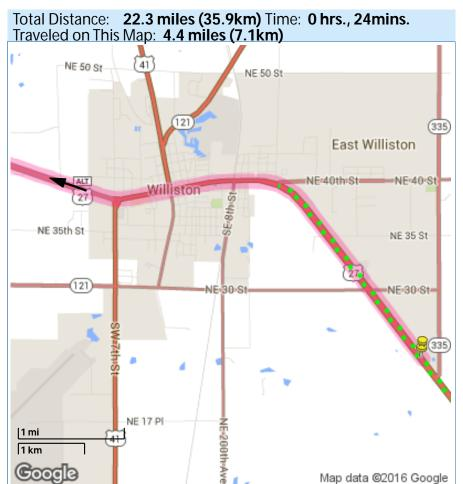


26a. Continue on US-27 N / NW Blitchton Rd Continue to follow US-27 N



21831 Us-27, Williston, FL to 1831 Fl-500, Chiefland, FL





27. Head northwest on US-27 N toward NE 25 St - Drive for 3.2 miles.

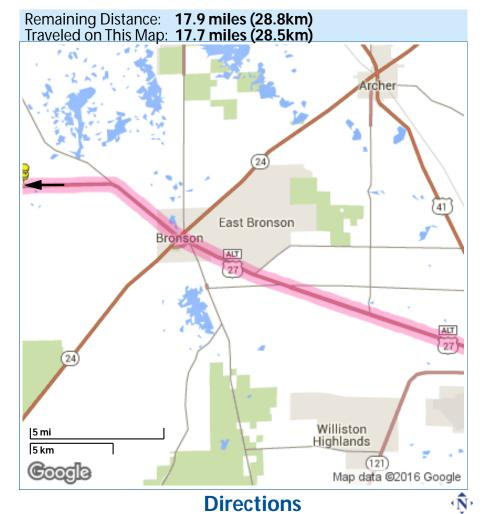
**Directions** 

- 28. Continue onto W Noble Ave Drive for 0.5 miles.
- 29. Continue straight onto US-27 ALT N Drive for 18.6 miles.



#### Continuing to 25443 Us-19, Old Town, FL





29a.Continue on US-27 ALT N

30



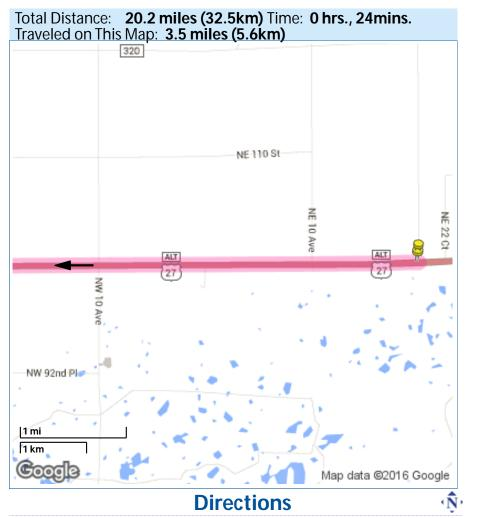
1831 FI-500, Chiefland, FL to 25443 Us-19, Old Town, FL





Continuing to 25443 Us-19, Old Town, FL





Remaining Distance: **16.7 miles (26.9km)**Traveled on This Map: **4.0 miles (6.4km)** 320 W 120 St 137 203 321 NW 110th St NW 110th St NW 40 NW 105th St Chiefland ALT SE4th Ave (500) (27 347 NW 92nd PI 1 mi 1 km NW 86th St Map data @2016 Google **Directions** 

30a. Head west on US-27 ALT N toward NE 10 Ave

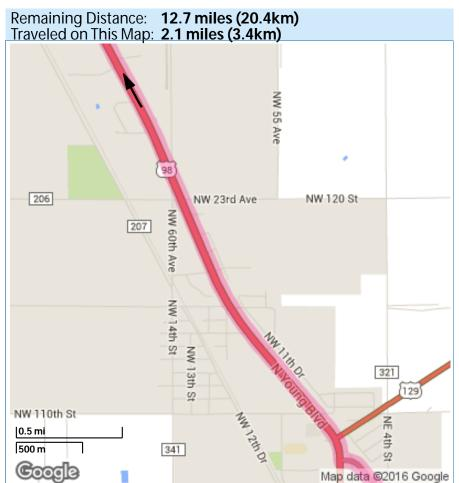
32

30. Head west on US-27 ALT N toward NE 10 Ave - Drive for 7.5 miles.



#### Continuing to 25443 Us-19, Old Town, FL





# **Directions**

34



- 31. Turn right onto N Main St Drive for a short distance.
- 32. Continue onto US-19 N / US-27 ALT N / US-98 N / Young Blvd Continue to follow US-19 N/US-27 ALT N/US-98 N Drive for 12.6 miles.



# Continuing to 4444 Us-19, Steinhatchee, FL



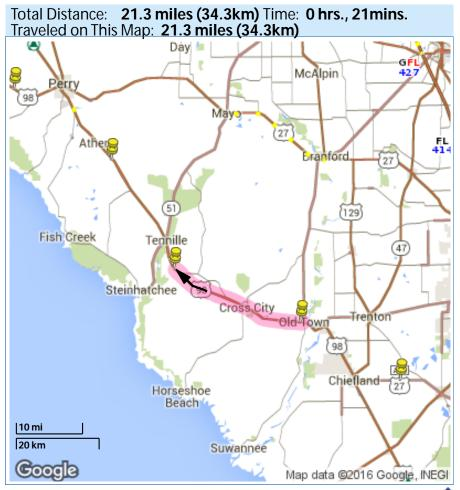


32a.Continue on US-19 N / US-27 ALT N / US-98 N / Young Blvd Continue to follow US-19 N/US-27 ALT N/US-98 N



#### 25443 Us-19, Old Town, FL to 4444 Us-19, Steinhatchee, FL

Мар **30** 



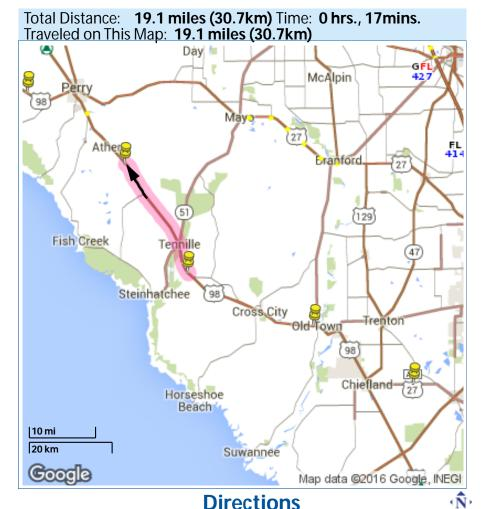
**Directions** 

33. Head west on US-19 N / US-27 ALT N / US-98 N toward Hatch St -Drive for 21.3 miles.



4444 Us-19, Steinhatchee, FL to 11595 Us-19, Perry, FL

Мар **31** 



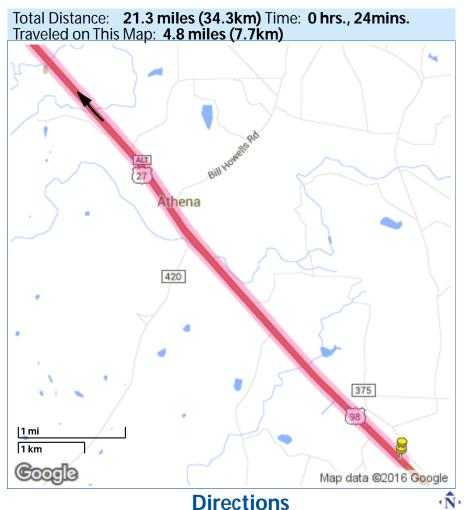
34. Head northwest on US-19 N / US-27 ALT N / US-98 N toward NW 888 St - Drive for 19.1 miles.

36



11595 Us-19, Perry, FL to 8430 W U.S 98, Perry, FL



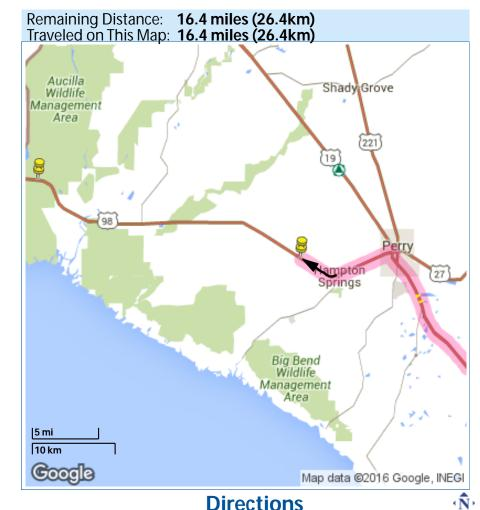


35. Head northwest on US-19 N / US-27 ALT N / US-98 N toward Bill Howell Rd - Drive for 13.7 miles.



# Continuing to 8430 W U.S 98, Perry, FL

Мар **33** 



36. Turn left onto W Hampton Springs Ave / W U.S 98 Continue to follow W U.S 98 - Drive for 7.6 miles.



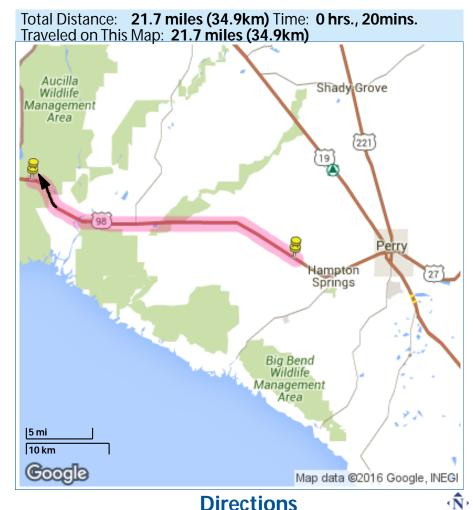
# **Construction Info**

» Construction - delays possible: I-10; from east of SR-291 to US-90 in Escambia County



8430 W U.S 98, Perry, FL to FI-30, Monticello, FL





37. Head northwest on US-98 W - Drive for 21.7 miles.



FI-30, Monticello, FL to 1806 Bloxham Cutoff Rd, Crawfordville, FL

Мар **35** 



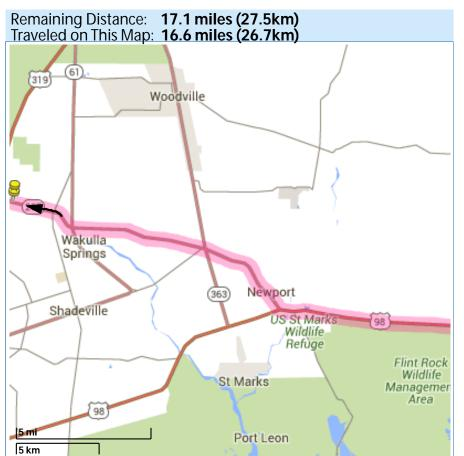
38. Head west on US-98 W toward FL-59 N - Drive for 9.3 miles.

40



#### Continuing to 1806 Bloxham Cutoff Rd, Crawfordville, FL





**Directions** 

Map data @2016 Google, INEGI

39. Turn right onto FL-267 N - Drive for 11.3 miles.

Wakulla Beach

Coogle



1806 Bloxham Cutoff Rd, Crawfordville, FL to 4648 Stoutamire Rd, Tallahassee, FL

Мар **37** 

Total Distance: 19.7 miles (31.7km) Time: 0 hrs., 20mins. Traveled on This Map: 4.5 miles (7.2km) 373A 373A Hilliardville 313 361 313 1 mi 1 km Google Map data @2016 Google

40. Head west on FL-267 N toward Lonnie Raker Ln - Drive for 19.5 miles.

**Directions** 



#### Continuing to 4648 Stoutamire Rd, Tallahassee, FL

**Map 38** 

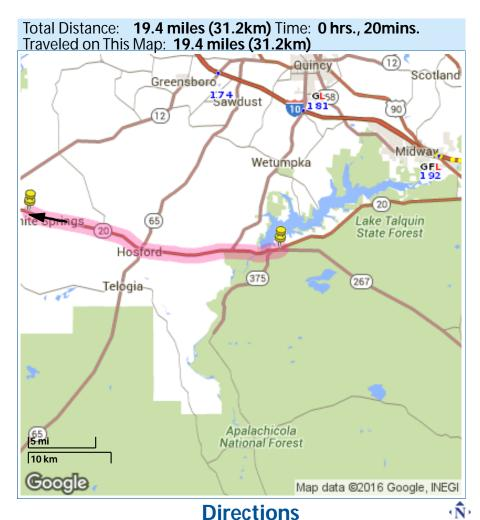


41. Turn right onto FL-20 E - Drive for 0.3 miles.



4648 Stoutamire Rd, Tallahassee, FL to 13311 Fl-20, Bristol, FL

Мар **39** 



42. Head west on FL-20 W toward Osprey Ln - Drive for 19.4 miles.

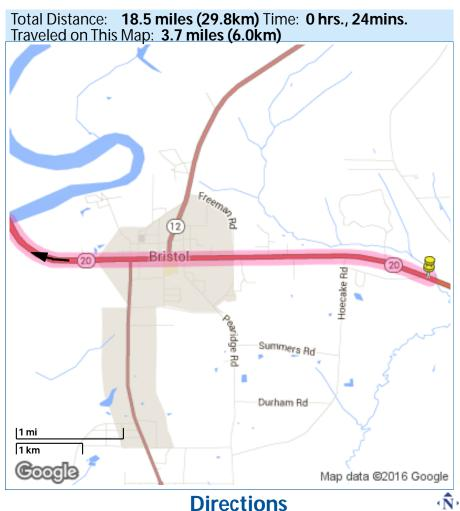
44

**Directions** 



#### 13311 FI-20, Bristol, FL to Co Rd 274, Altha, FL



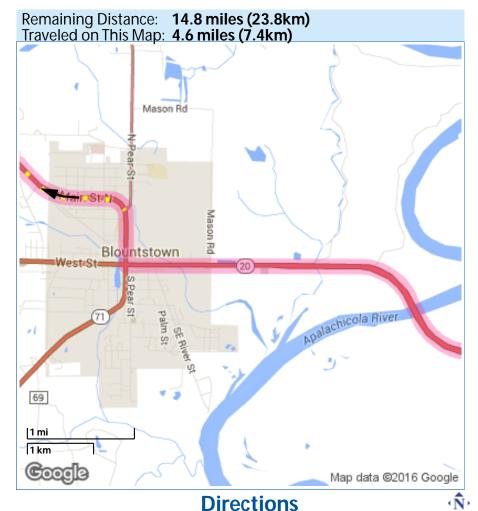


43. Head west on FL-20 W toward Old Post Rd - Drive for 7.0 miles.



#### Continuing to Co Rd 274, Altha, FL





44. Turn right onto FL-71 N / Main St N Continue to follow FL-71 N - Drive for 9.6 miles.



# **Construction Info**

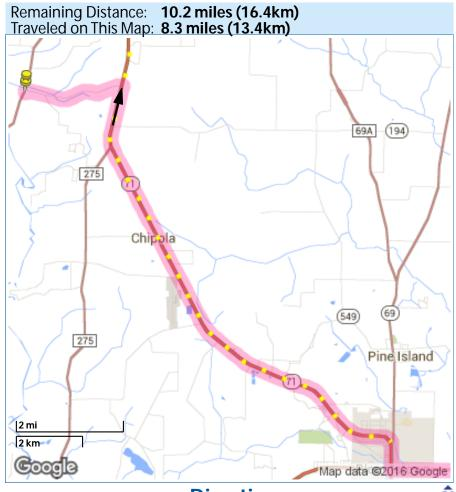
» Construction - delays possible: SR-71; SR-69 (Pear St) to Jackson County line. Resurfacing.



#### Continuing to Co Rd 274, Altha, FL







**Directions** 

44a.Continue on FL-71 N / Main St N Continue to follow FL-71 N



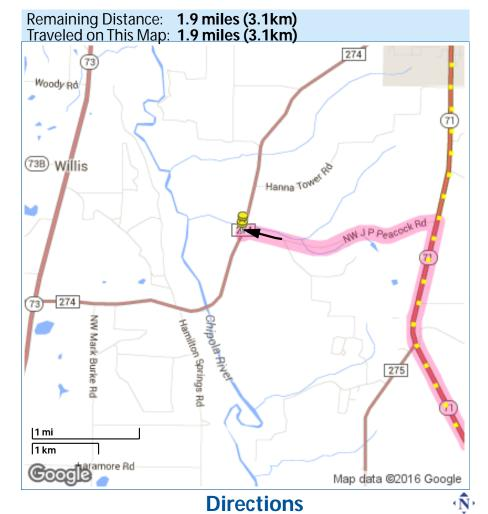
# **Construction Info**

» Construction - delays possible: SR-71; SR-69 (Pear St) to Jackson County line. Resurfacing.



#### Continuing to Co Rd 274, Altha, FL





45. Turn left onto NW J P Peacock Rd - Drive for 1.9 miles.

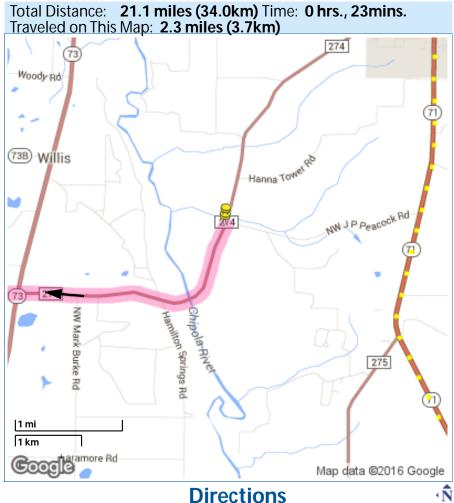
46. Turn left onto Co Rd 274 - Drive for a short distance.



Co Rd 274, Altha, FL to 16739 Us-231, Fountain, FL





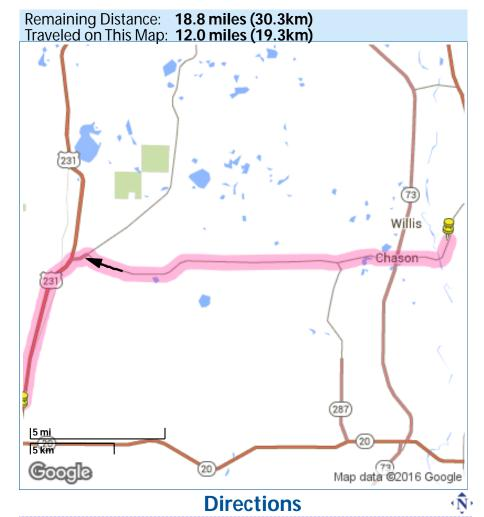


47. Head southwest on Co Rd 274 toward Hamilton Springs Rd - Drive for 14.3 miles.



Continuing to 16739 Us-231, Fountain, FL





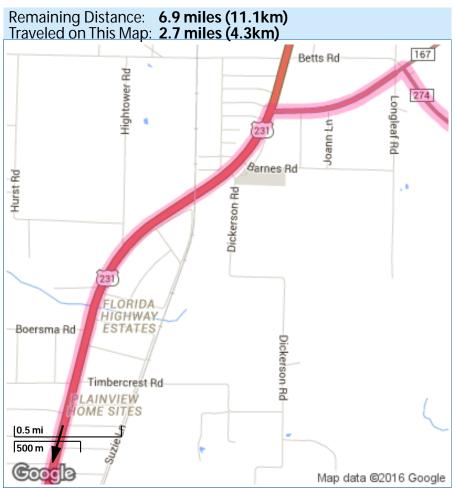
47a.Head southwest on Co Rd 274 toward Hamilton Springs Rd

50



#### Continuing to 16739 Us-231, Fountain, FL





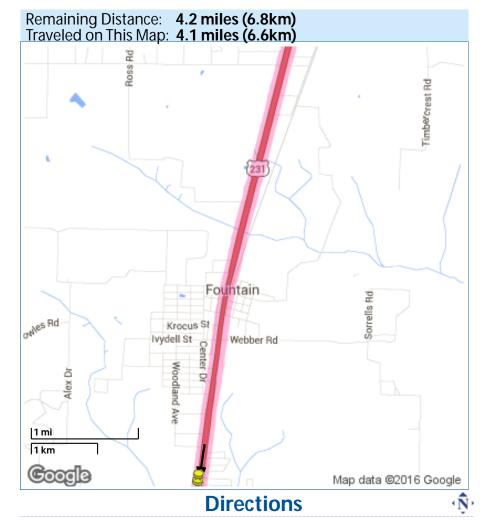
# **Directions**

- 48. Turn left onto Co Rd 167 Drive for a short distance.
- 49. Continue onto State Hwy 167 Drive for 0.6 miles.
- 50. Turn left onto US-231 S Drive for 6.2 miles.



# Continuing to 2823 N E Ave, Panama City, FL





50a.Continue on US-231 S



16739 Us-231, Fountain, FL to 2823 N E Ave, Panama City, FL







Map data ©2016 Google elgee **Directions** 

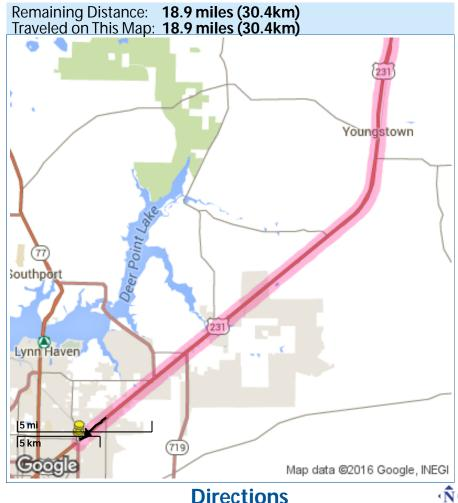
|1 mi

51. Head south on US-231 S - Drive for 22.5 miles.



# Continuing to 2823 N E Ave, Panama City, FL





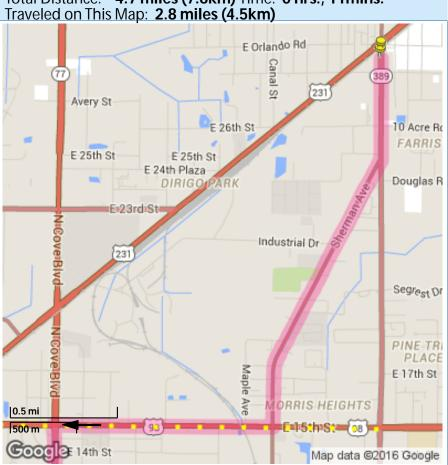
52. Turn left onto FL-389 S - Drive for a short distance.



#### 2823 N E Ave, Panama City, FL to 805 W 11Th St, Panama City, FL



Total Distance: 4.7 miles (7.6km) Time: 0 hrs., 11mins.



#### **Directions**

- 53. Head south on FL-389 S / N E Ave toward C2314 / Game Farm Rd -Drive for 0.5 miles.
- 54. Turn right onto Sherman Ave Drive for 1.4 miles.
- 55. Turn right onto E 15th St Drive for 1.0 miles.

(continued on next page)





(continued from previous page)

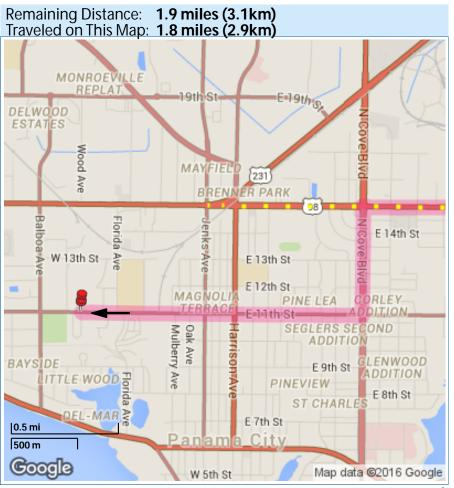
### **Construction Info**

» Construction - delays possible: US-98 (SR-30A) (15th St); West of Jenks Ave to SR-389 (East Ave). Resurfacing.



#### Continuing to 805 W 11Th St, Panama City, FL





### **Directions**



- 56. Turn left onto N Cove Blvd / Martin Luther King Jr Blvd Drive for 0.5 miles.
- 57. Turn right onto E 11th St Drive for 1.3 miles.



# **TripTik®** Scenic Information









**US-27** Location:

I-75 to CR-326 near Morriston

**Description:** 

Thoroughbred horses and cattle roam the green hills between the large farms and estate homes bordered by low wooden fences. Listen to the quiet of the countryside for a pleasant pause in your journey.